Tourism and the environment

Towards a reporting mechanism in Europe



ANNEX 2. Indicator assessment TOUR001 Tourism flows (2). Overnight stays

ETC/ULS consortium partners: Environment Agency Austria, ALTERRA Research Institute, The Institute of Geodesy, Cartography and Remote Sensing (FOMI), space4environment, GISAT, The International Council for Local Environmental Initiatives (ICLEI), Universitat Autònoma de Barcelona (UAB), Universidad de Málaga (UMA)

European Environment Agency European Topic Centre on Urban, Land and Soil Systems



Cover design: ETC/ULS Cover photo: Coastal urbanisation in Mallorca (Spain), © Bing Maps Layout: Francesc Romagosa (ETC/ULS)

Legal notice

The contents of this publication do not necessarily reflect the official opinions of the European Commission or other institutions of the European Union. Neither the European Environment Agency, the European Topic Centre on Urban Land and Soil Systems nor any person or company acting on behalf of the Agency or the Topic Centre is responsible for the use that may be made of the information contained in this report.

Copyright notice

© European Topic Centre on Urban Land and Soil Systems (2018) Reproduction is authorized provided the source is acknowledged.

More information on the European Union is available on the Internet (http://europa.eu).

European Topic Centre on Urban Land and Soil Systems (ETC/ULS) Departament de Geografia Universitat Autònoma de Barcelona (UAB) 08193 – Bellaterra Spain

Tel.: +34 935813520 Web: uls.eionet.europa.eu

Indicator name: TOUR001 – Tourism flows (2). Overnight stays

Assessment

Indicator name

TOUR001c – Overnights spent at tourist accommodation establishments (residents and non-residents)
TOUR001d – Share of overnights spent at tourist accommodation establishments
TOUR001e – Overnights spent at tourist accommodation establishments (time series)
TOUR001f – Percentage of total nights spent at tourist accommodations establishments in coastal areas

Key policy question

What are the most tourism intensive regions in Europe?

Key message

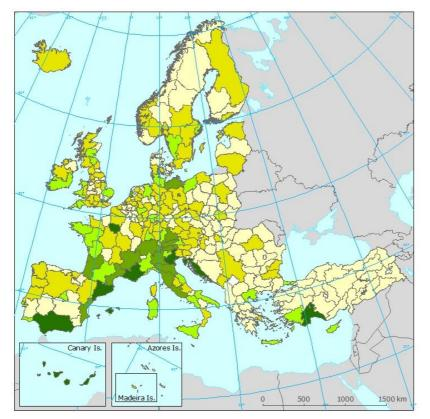
Nights spent by tourists are unevenly distributed in Europe at regional level. Data show significant differences between territories, as well as the distribution of resident and non-resident nights spent at tourist accommodation establishments.

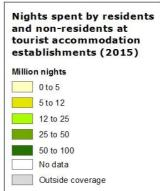
Key assessment

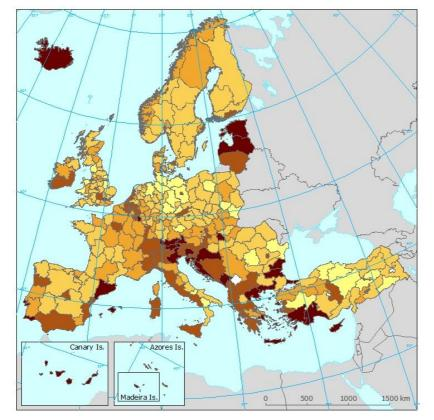
The most attractive regions for tourists (in total number of overnight stays at official tourist accommodation establishments in 2015) are mainly concentrated in South-western Europe, including the Spanish Mediterranean coastline, Southern France (and Ille de France as well), the Alpine region, Northern Italy, and coastal Croatia. In absolute numbers, only few regions stand out among the others, with more than 50 million overnight stays. Four of them are in Spain (Catalonia, Andalusia, Balearic Islands, and Canary Islands), two in France (Ille de France, and Provence-Alpes-Cote d'Azur), one in Italy (Veneto), and one in Croatia (coastal Croatia). A good number (or the majority) of regions in Portugal, Spain, France, Italy, Austria, Germany, the Netherlands, United Kingdom, and Ireland register more than 5 million of annual overnight stays, which means a relatively high level of tourism attractiveness. On the contrary, some Scandinavian regions and most Eastern European regions register less than 5 million overnight stays.

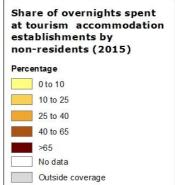
Most European regions receive more residents (domestic tourists) than non-residents (international tourists). Exceptions use to be those regions that receive the highest number of total overnight stays, previously mentioned.

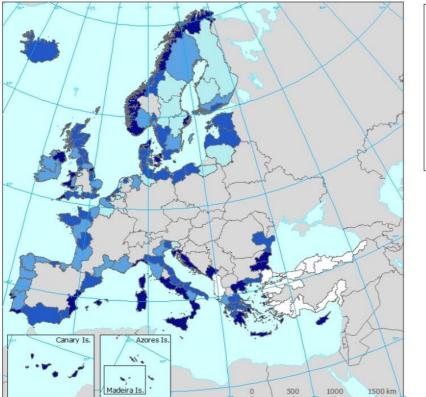
In the case of coastal NUTS 2 regions, overnight stays use to be highly concentrated in the coastal municipalities. This shows the high attraction factor that seaside has for tourists. This happens in a very clear way (concentration of more than 65 % of the total overnight stays at the region level in coastal municipalities) on all of the Mediterranean islands, Portuguese and Spanish Atlantic islands (Azores, Madeira, Canary Islands), and in the coastal regions of Southern Italy (and some Northern regions too), Mediterranean regions of Spain, United Kingdom (most part of its coastal regions), Denmark, Germany, Poland, Iceland, Estonia, Romania, and in an even more intensive way in Norway, Croatia, and Bulgaria.

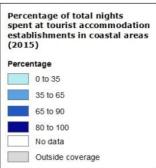










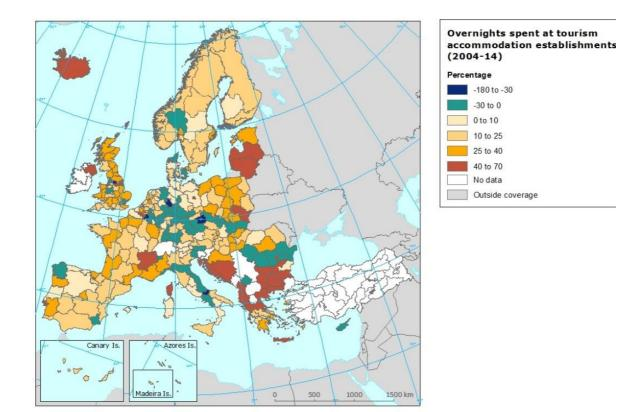


Specific policy question

How is the demand for visiting Europe increasing?

Specific assessment

The map of the evolution of overnight stays between 2004 and 2014 shows how there was a general increase of number of both overnight stays by residents and non-residents throughout Europe during that period. This is a reflection of the overall increase of tourism numbers that most of the European countries have experienced during the last years.



Specifications

DPSIR

D

Rationale

This indicator informs about the tourism attractiveness of each region and its evolution over time. It also informs about the origin of the visitors, distinguishing between domestic tourists (short distance tourists) and international tourists (longer distance tourists). This indicator and tourism arrivals indicator complement each other, since tourism arrivals indicator measures the total number of trips to a country, and overnight stays indicator measures the length of stay (in days) of those trips. However, overnights better reflect the impact of tourism on the destination than tourism arrivals.

Policy context

EC and national policies on tourism and sustainable tourism.

Methodology for indicator calculation

Data is directly provided by EUROSTAT statistics (tour_occ_nin2).

Data specifications

Data comes from EUROSTAT.

Data sets uncertainties

Data only takes in consideration official commercial establishments. It does not cover other types of tourism accommodation (B&B, sharing economy establishments, second homes, etc.).

Ownership and contacts

ETC/ULS.

European Topic Centre on Urban Land and Soil Systems (ETC/ULS) Departament de Geografia Universitat Autònoma de Barcelona (UAB) 08193 – Bellaterra Spain

Tel.: +34 935813520 Web: uls.eionet.europa.eu The European Topic Centre on Urban, Land and Soil Systems (ETC/ULS) is a consortium of European institutes under contract of the European Environment Agency.

European Environment Agency European Topic Centre on Urban, Land and Soil Systems

