Tourism and the environment

Towards a reporting mechanism in Europe



ANNEX 6. Indicator assessment TOUR004

Tourism density and intensity (1). Tourism density



Cover design: ETC/ULS

Cover photo: Coastal urbanisation in Mallorca (Spain), © Bing Maps

Layout: Francesc Romagosa (ETC/ULS)

Legal notice

The contents of this publication do not necessarily reflect the official opinions of the European Commission or other institutions of the European Union. Neither the European Environment Agency, the European Topic Centre on Urban Land and Soil Systems nor any person or company acting on behalf of the Agency or the Topic Centre is responsible for the use that may be made of the information contained in this report.

Copyright notice

© European Topic Centre on Urban Land and Soil Systems (2018) Reproduction is authorized provided the source is acknowledged.

More information on the European Union is available on the Internet (http://europa.eu).

European Topic Centre on Urban Land and Soil Systems (ETC/ULS) Departament de Geografia Universitat Autònoma de Barcelona (UAB) 08193 – Bellaterra Spain

Tel.: +34 935813520 Web: uls.eionet.europa.eu

Indicator name: TOUR004 – Tourism density and intensity (1). Tourism density

Assessment

Indicator name

TOUR004a - Number of bed places per km² by NUTS2 TOUR004b - Number of bed places per km² in urban areas TOUR004c - Number of bed places per km² in rural areas TOUR004d - Number of bed places per km² in coastal areas TOUR004l - Number of overnight stays per km² by NUTS 2

Key policy question

How is tourism concentrated in space?

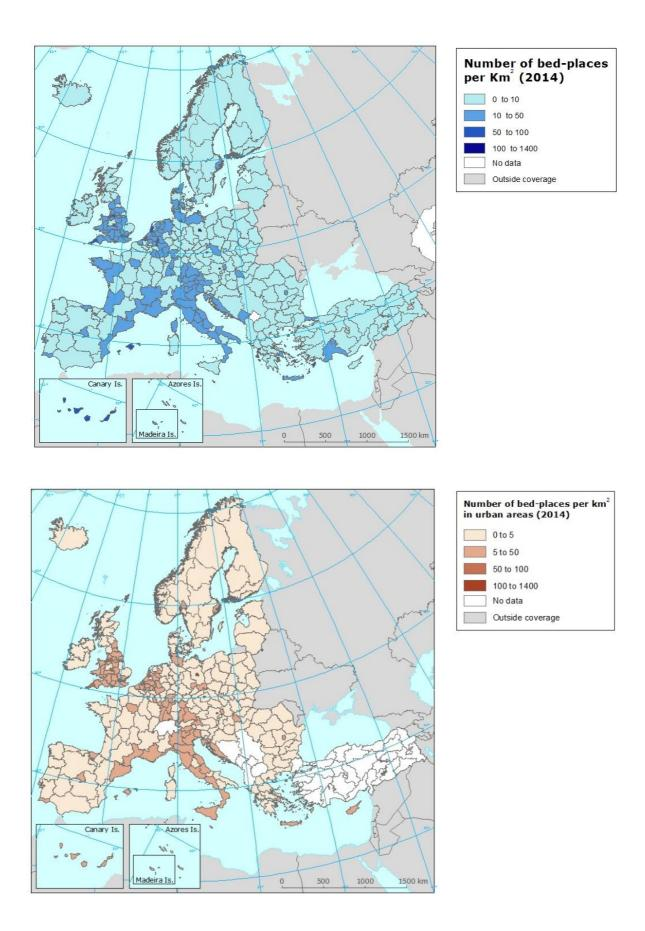
Key message

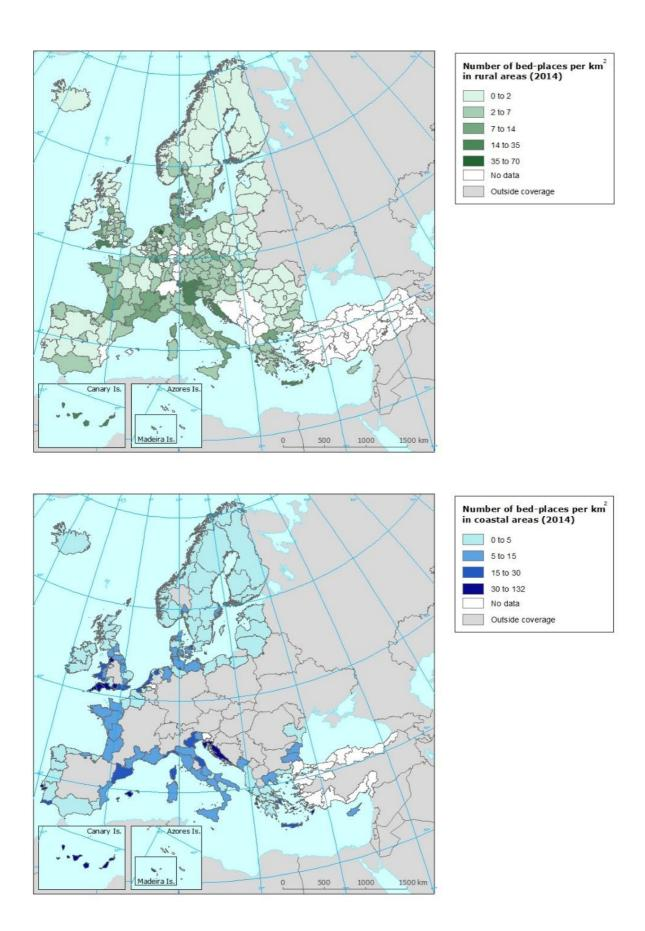
Some European regions (regardless of their territorial context: mountain, coastal, rural, etc.) have a high density of tourist accommodation supply (official commercial bed-places) per km², showing a potential high pressure on the territory, and as a consequence, potential environmental and social impact, especially on sensitive areas. On the contrary, other regions (most of them in rural areas of Europe) show a low density. Regarding tourists or demand density, measured through the total overnight stays per km², in most of the European regions is relatively low (below 2,500 annual stays per km²). Higher numbers are mainly concentrated in urban and metropolitan regions.

Key assessment

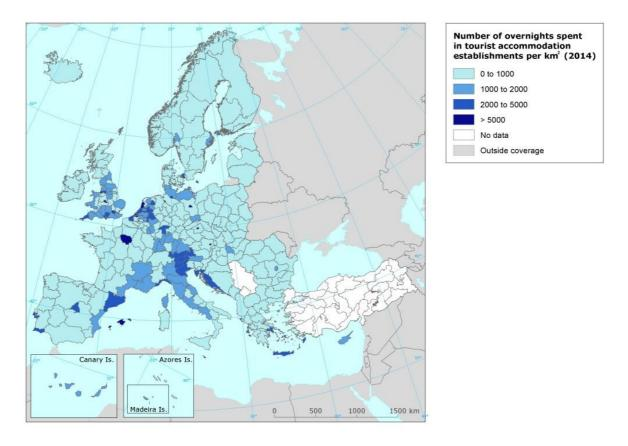
Density of tourist accommodation at regional level in Europe (bed- places per km²) is relatively low (below 10 bed places per km²) for the majority of regions and countries. Higher densities (between 10 and 50 bed-places per km²) can be found in most regions in England, the Netherlands, the continental Italy, Montenegro, and some of the regions of Spain, France, Germany, and Austria, among other countries. The highest densities -more than 50 bed-places per km²- appear in very small NUTS 2 regions, with the exception of the Balearic and Canary islands in Spain.

However, differences can be seen if the analysis considers only urban areas, rural areas, or coastal areas inside each NUTS 2 region. The urban areas that have higher densities of tourist accommodation supply are mainly located in those regions that have high levels of urbanisation (although not all of them, i.e. Madrid, Dublin, Warsaw, Budapest, etc.). Rural areas of high density of bed-places are important in France, Italy, Greece, Austria, Czech Republic, England, Denmark, among other countries. Coastal municipalities that have very high levels of bed-places density are located in regions such as Balearic and Canary islands in Spain, Liguria in Italy, coastal Croatia, Ionia Nisia and Notio Aigaio archipelago regions in Greece, Southern and Western coastal regions of England, Noord Holland and Zeeland in the Netherlands, Algarve and metropolitan area of Lisbon in Portugal, Hovedstaden in Denmark, etc.





Regarding tourists or demand density, measured through the total overnight stays per km², is relatively low (below 2,500 annual stays per km²) in most of the European regions. Higher numbers are mainly concentrated in urban and metropolitan regions, in some cases with a very small territory. These are the cases of country capitals such as London, Paris, Berlin, Madrid, Lisbon, Brussels, Amsterdam, Prague, Copenhagen, or Vienna, but also other metropolitan areas, such as Greater Manchester, Merseyside (Liverpool), and the West Midlands (Birmingham) in the United Kingdom; Bremen and Hamburg in Germany; or Zuid Holland (Rotterdam) in the Netherlands. If we do not consider those urban areas, there are only few regions that had more than 2,500 overnight stays per km² in 2014. Most of them -but not all- are located in Southern Europe: the Algarve and Madeira Islands in Portugal; the Balearic and Canary Islands in Spain; the Veneto and Bolzano-Bozen regions in Italy; the coastal region of Croatia; the Greek insular regions of Notio Aigaio, Kriti, and Ionia Nisia; the Tirol and Salzburg regions in Austria; Zeeland and Lindburg in the Netherlands; and Cornwall in the United Kingdom. From all this previous list of regions, though, only the Balearic Islands and Zeeland had more than 5,000 overnight stays per km² in 2014.



Specifications

Indicator definition

The indicator shows the geographical density of tourism supply and demand. From the supply side, it measures the density specifically from the commercial lodging point of view (data is based on the number of official bed places in tourist accommodation establishments available per each NUTS 2 region per km². in relation to the surface of that region). From the demand side, it measures the as well as tourism demand (overnights spend at tourist accommodation establishments) also per NUTS 2. Accordingly, it is presented as two subindicators: 1) number of available beds per km² (global -TOUR004a-, in urban areas -TOUR004b-, in rural areas -TOUR004c-, and in coastal areas -TOUR004d-); and 2) number of overnights spent in tourist accommodation establishments per km² (TOUR004l).

DPSIR

Р

Rationale

This indicator is highly relevant since it shows the relative importance of tourism lodging supply as well as total annual overnight stays in each territory in relation to its surface (pressure indicator). Tracking the number of available beds in a destination is also a way of measuring the potential impact of tourism on residents' way of life.

Policy context

EC and national policies on tourism and sustainable tourism.

Methodology for indicator calculation

TOUR004a, b, c, and d have been developed by calculating the ratio of number of commercial tourism lodging (bed places) divided by the surface of the region (NUTS 2). Numbers are expressed as bed places per km². The same methodology has also been developed for calculation of bed places density in urban areas, bed places density in rural areas, and bed places density in coastal areas, in all these cases according to EUROSTAT classification of types of territory.

TOUR004l has been developed by calculating the ratio of total annual overnight stays in commercial tourist accommodations divided by the surface of the region (NUTS 2). Numbers are expressed as overnight stays per km².

Data specifications

Data comes from EUROSTAT (tour_cap_nuts2; tour_cap_nuts2c; tour_cap_nuts2d; tgs00111). Data from Albania, Bosnia and Hercegovina and Switzerland is reported at NUTS0. Data from Switzerland and Turkey has been provided by national tourism statistics.

Data sets uncertainties

Data only takes in consideration official commercial establishments. It does not cover other types of tourism accommodation (B&B, sharing economy establishments, second homes, etc.).

Ownership and contacts

ETC/ULS.

Tourism and the environment. Towards a reporting mechanism in Europe

European Topic Centre on Urban Land and Soil Systems (ETC/ULS) Departament de Geografia Universitat Autònoma de Barcelona (UAB) 08193 – Bellaterra Spain

Tel.: +34 935813520 Web: uls.eionet.europa.eu The European Topic Centre on Urban, Land and Soil Systems (ETC/ULS) is a consortium of European institutes under contract of the European Environment Agency.

